## **SPECIFICATIONS**

Model	HTS-420R
Angle measurement	
Angle measuring principle	Absolute Encoding
Minimum Readout	1"/5"/10"(0.3mgon/1.5mgon/3mgon) optional
Accuracy <sup>1</sup>	2"
Distance measurement (Prism mode)	
Range <sup>3</sup>	Single Prism: 3000m (9,842ft.) Three Prisms: 6000m (19,685ft.) Reflective Sheet: 800m (2,624 ft.)
Accuracy	±(2mm+2ppm)
Measuring Time	Repeat/Tracking: 0.8s/0.3s
Distance measurement (Reflectorless)	
Range	Single Prism: >7500m (24606 ft) Reflectorless Range <sup>2</sup> : 600m (1968.5 ft)
Measuring Time	1.5s
Accuracy	±(3mm+2ppm)
Telescope	
Magnification	30X
Field of view	1°30' (2.7m at 100m)
Minimum Focusing Distance	1.5 m
Reticle	Illuminated
Tilt Sensor	
System	Dual-axis liquid tilt sensor
Working Range	±3'
Accuracy	1"
Communication	
Internal Data Memory	Approx. 20,000 Points
Interface	Standard RS232, SD card4, Micro USB
Wireless Communication	Bluetooth
Data Format	ASCII
Power Supply	
Battery Type	Rechargeable Li-ion battery
Voltage/Capacity	BT10: 7.4V (DC) / 3000mAh
Operating Time⁵ With BT10	Optimal 16 hours (Continuous angle measurement every 30 seconds) / 10 hours (typical)
Measuring Times	Approx. 12000 times
Other	
Display	LCD display with adjustable contrast; 280 X 160 pixels; 6 lines X 25 characters
Keyboard	2 sides Alphanumeric backlit crystal keyboard
Operation System	Real-time Operating System (UDOS)
Weight	Incl. Battery&Tribrach: Approx. 5.5kg (12.1lb)
Plummet	
Туре	Laser point, 4 brightness levels adjustment / Optical plummet (optional)
Centering Accuracy	1mm at 1.5m instrument height
Environmental	
Operating Temperature	-20°C ~+50°C( -4°F to +122°F)
Storage Temperature	-40°C ~+70°C(-40°F to + 158°F)
Dust&Water Proof (IEC60529 Standard)/Humidity	IP65, 95%, non-condensing
*1 Standard deviation based on ISO 17123-3.	

<sup>1</sup> Standard deviation based on ISO 17123-3. 2 Calculated by Kodak Gray Card white side (90% reflective), exact distance depends on measuring object, obsen

**Hi-Target Surveying Instrument Co., Ltd** 

<sup>\*4</sup> Maximum extension up to 32GB.





AUTHORIZED DISTRIBUTION PARTNER

**C€** IP65

ADD: Building 13, Tian'An Technology Zone HQ Center, No. 555, North of Panyu RD, Panyu District, 511400 Guangzhou, China. www.hi-target.com.cn +86-20-28688296 info@hi-target.com.cn







Lanculated by Kodak Gray Card white side (90% reflective), exact dist
Good condition: no haze, visibility about 40km, moderate sunlight,




HTS-420R adopts absolute coding technology, the angle measurement accuracy is 2". The prism-free measurement range reaches 600m with the advanced EDM design. The stable performance provides customers with a wonderful user experience. It adopts an icon-based operation interface and has a variety of interfaces, such as RS232, USB, SD card, etc., which provides better human-computer interaction. A great diversity of measurement procedures meet various professional measurement scenarios.



2.Built-in multi-function calibration software, the maintenance convenience is greatly improved.



3.Double-axis compensator, high-precision bead shafting, sealed encoder disk, stable measurement and high precision.



■ 1.Advanced EDM design ensures measurement accuracy and stability.Reflectorless range 600m



card. Supports USB cable and U disk data transmission in various formats, such as (\*.csv), (\*.txt), (\*.dat), (\*.dxf), (\*.gt7), (\*. htf) etc



 5.Backlit keyboard. dark environment, also easy to operate.



● 6.Support SurVCE, FieldGenius and Hi-Survey connection, and support secondary development.



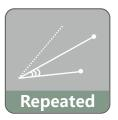
## **Function**







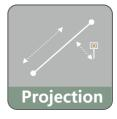





















- [Adjust] VI View Adjust Param. F2 Adjust Index Revor F3 Adjust Tilt X (3) F4 Adjust Tilt Y
- Built-in multi-function calibration software, the maintenance convenience is greatly improved.
- TS-Check professional fault diagnosis software can locate the fault point accurately and provide you with more convenient after-sales service.

## **Application**







Tunnel



Construction



Railway



Mining



Road